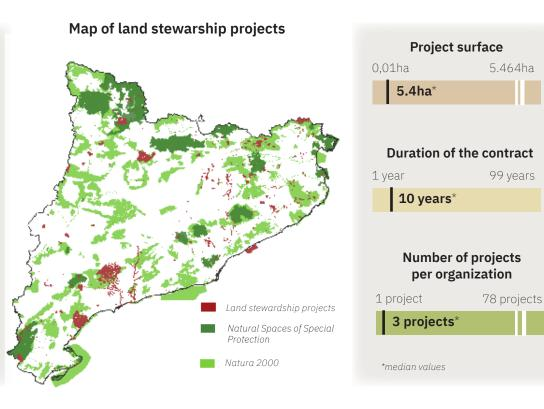
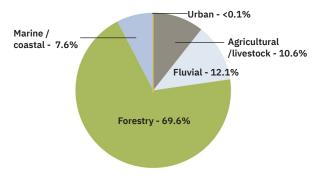
## Land Stewardship Inventory 2019

Land stewardship is a combination of strategies to involve landowners and land users, and also all citizens, in nature conservation. It is developed by contracts or agreements between land stewardship organizations and the owners of the properties.





## Surface by land stewardship field



## Presence of species and habitats of interest\*

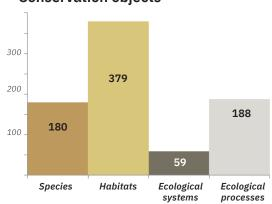
49% with species presence 73% with habitats presence 14% without presence

**72.8%** of the land stewardship surface inside Natura 2000

**43%** of the projects with a management plan

**89%** of the projects are being monitored

## **Conservation objects**



You can check online land stewardship map in Catalonia, with data and interactive graphics www.xcn.cat/inventari



With the support of



5.464ha

99 years

<sup>\*\*</sup> Species on Birds Directive, Habitats Directive, Catalogue of threatened flora of Catalonia and proposal of Catalogue of threatened fauna of Catalonia; and Habitats of Community